

Disclaimer

While every care has been taken to ensure the accuracy of this data, the Council of the City of Gold Coast (Council) does not guarantee the accuracy of the information contained in this publication.

首选

Norfolk

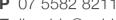
Any person using or relying on this information does so on the basis that Council does not bear any responsibility or liability for any errors, faults, defects or omissions on the map. The details on this map were accurate at the time of publication. However, pathway conditions can change quickly or unexpectedly. Council cannot guarantee the ongoing accuracy of all information.

Indicators on this map that relate to the level of access for people with disabilities are based on Australian Standards, which may not meet the requirements of all individual abilities.

Budds Beach Community services and facilities Reserve

Pandanus Ave

- 1 Surfers Paradise Foreshore and Beach
- (2) Appel Park and Wharf on Nerang River
- 3 Surfers Paradise Police Station
- 4 Orchid Avenue
- 5 Surfers Paradise Transit Centre (bus station)
- 6 Surfers Paradise Visitor Information and



E liveable@goldcoast.qld.gov.au

GOLDCOAST.

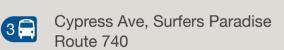
TransLink bus and G:link stops and route numbers

Ferny Ave at Palm Ave, Surfers Paradise Routes 700, 705, TX2, TX3 (north)

Remembrance Dr at Bruce Bishop Carpark Routes 705, 731, TX2, TX3 (north)



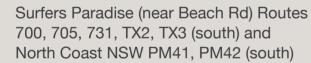
Remembrance Dr at Markwell Ave Routes 700, 705, 731, TX2, TX3 (south)



Cypress Avenue G:link station Routes GLKS, GLKN



Cavill Avenue G:link station Routes GLKS, GLKN



Surfers Paradise G:link station Routes GLKS, GLKN

Useful Contacts

City of Gold Coast

P 1300 465 326 or **P** 07 5582 8211

W cityofgoldcoast.com.au

You can also search for City of Gold Coast in your app store.

Emergency

P 000 (call triple zero for fire, ambulance, police)

National Relay Service

P 13 3677

(for people with speech or hearing impairment) W relayservice.gov.au

SMS Relay

P 0423 677 767

Speak and Listen

P 1300 555 727

National Translating and Interpreting Service (TIS)

P 13 1450

Disability Services Queensland P 13 7468

Community Directory

W cityofgoldcoast.com.au/communitydirectory

Community Transport Services

(for eligible people with a disability and/or seniors)

Gold Coast Community Transport **P** 07 5531 3312

Volunteering Services Australia

P 07 5526 5288

Transcord Community Transport

Gold Coast Cabs

- **P** 13 1008 or **P** 07 5588 1234 from mobile phones
- P 13 6294 for wheelchair accessible taxis
- maximum two chairs/taxi, pre-booking advised.

Queensland Rail

For information about level of accessibility at stations and passes for people with vision impairment.

P 13 1617

W queenslandrailtravel.com.au/travelwithus/ onboardexperiences/accessibility

Translink (buses, light and heavy rail) To plan your trip and for information on wheelchair

accessible buses and routes (interpreters available).

P 13 1230 or **P** 07 3851 8700

W translink.com.au/travel-with-us/accessibility



A city for everyone

We're working to create a city where everyone is included, can live, visit and conduct business.

This map provides accessibility information on Surfers Paradise.

For details on other accessibility projects, contacts for community programs and support services, and other versions of this map:

P 07 5582 8211

W cityofgoldcoast.com.au/inclusion

Map Legend

Accessible toilet Accessible beach shower

Ambulant toilet

没x2 Accessible parking (spaces)

Accessible barbecue with tables Accessible beach ramp

0 Post office

—G: G:link tramline and station

Bus stop with shelter and seating (refer to separate numbered list)

Bus stop (no shelter)

Taxi rank

Public telephone

Public telephone with Telstra Wi-Fi Pathway <1:20 grade (flat)

Pathway 1:20 - 1:14 grade

(moderate slope) Pathway >1:14 grade (steep)

Pathway (undefined)

Road

Stairs Pedestrian crossing

Pedestrian crossing with signals

Drinking fountain Toilet (not wheelchair accessible)

Shopping centre

Playground

Baby change facilities 0

Fishing spot (jetty or pontoon)

Boat ramp Lifeguard tower

Seating (not all shown)

Seating with shelter

Building entry Park or reserve

Carparking



6 Surfers Paradise **Visitor Information** and Booking Centre

Services include travel information, maps and brochures, reservations and sales for accommodation, tours, cruises and transfers, theme park ticket sales, event information and general enquiries.

2 Cavill Avenue, Surfers Paradise **P** 1300 309 440



7 Cavill Avenue Mall

Located in the heart of the Surfers Paradise shopping and entertainment precinct, the pedestrian mall features dining, entertainment and retail outlets and provides access from Cavill Avenue G:link station to the Surfers Paradise Foreshore and beach.



There are two G:link light rail stations in central Surfers Paradise. Surfers Paradise Station gives you the most direct access to Q1 Tower and Skypoint Observation Deck. Cavill Avenue Station is located adjacent to Circle on Cavill and is the most direct access to Orchid Avenue, Cavill Mall and the Appel Park Wharf section of the Surfers Central

1 Surfers Paradise Foreshore and Beach

Surfers Paradise Foreshore connects the heart of Surfers Paradise to the beach and

There are several beach access points and public amenities along the Foreshore.

creates an accessible public space with infrastructure for recreational activities and events.



4 Orchid Avenue

Located in the heart of the Surfers Paradise shopping and entertainment precinct, Orchid Avenue includes a number of dining and accommodation options and is the city's main destination for nightlife.

Electronic versions of this map

Electronic versions of this map with interactive features for use on desktop computers and mobile devices (with options for both iOS and Android), can be accessed from the link below.



W cityofgoldcoast.com.au/mobilitymaps

G:link stations

Riverwalk along the Nerang River.

security patrols.

10 Beach Road, Surfers Paradise

bus depot at the rear of building.

5 Surfers Paradise

Transit Centre

Includes a coach station for long distance

coaches with services to Brisbane, Byron

Bay and beyond (no local bus services). The

booking hall of the Transit Centre has been

centre. Level access to the building is from the

The adjoining Bruce Bishop Carpark offers

designated accessible car parking spaces

available. The carpark has 24 hour closed

circuit television surveillance (CCTV) and

car parking spaces on seven levels, with 12

redeveloped into 'The 4217' food and retail

(bus station)